# Our 50 States Atlas Workbook

## Sample Pages



Mary Evelyn Notgrass McCurdy, Editor Donna Ellenburg, Contributing Editor

> Illustrations by Anna Higgins Maps by Nate McCurdy

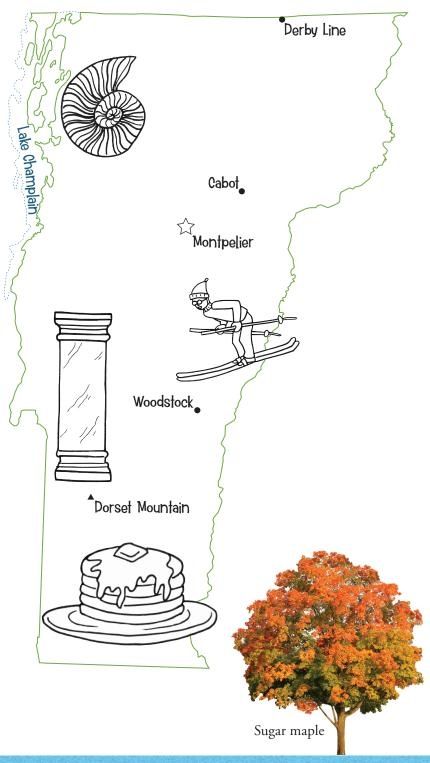
### New England: Vermont



Write the word **quarry** on the blank. Trace over the faint lines and add your own details to illustrate a granite quarry in Vermont.

a large pit from which stone or other materials are removed from the earth





- 1. Look at Vermont's state flag, bird, tree, and flower pictured on this page.
- 2. Color Vermont orange on the map at the beginning of this book.
- 3. Color the star that marks Montpelier, the capital of Vermont, yellow.
- 4. Draw a book beside Derby Line to represent the Haskell Free Library on the border between the U.S. and Canada.
- 5. Color the fossil from Lake Champlain light gray.
- 6. Draw a block of cheese beside Cabot.
- 7. Draw more lines on the column to make it look like marble from the Danby Quarry.
- 8. Color the pancakes that are covered with Vermont maple syrup.
- Color the skier who is heading down the mountain in Woodstock and will ride the chair lift back to the top.



Hermit thrush



Purple clover




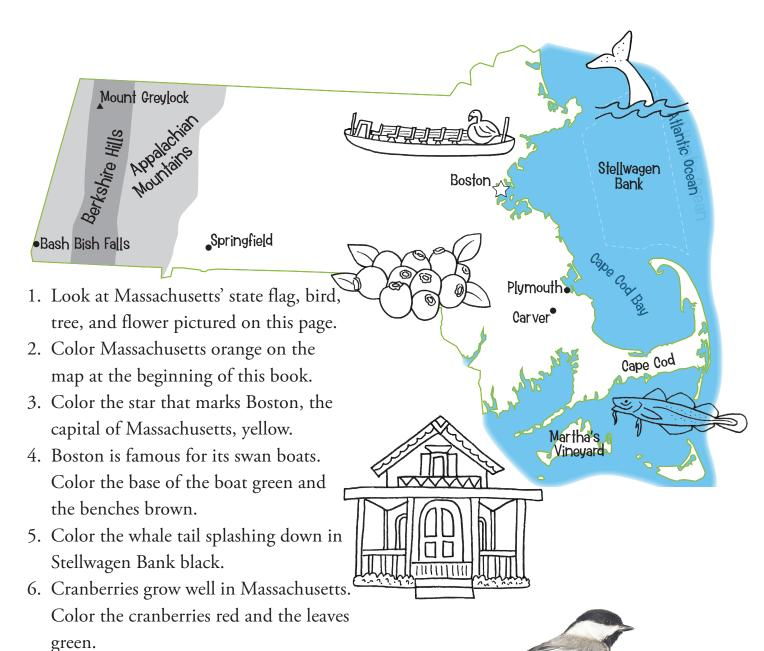
#### New England: Massachusetts



Write the word **cape** on the blank. Trace over the faint lines and add your own details to illustrate Cape Cod. You might want to add a sunrise in the sky or a boat in the water.

a large piece of land that extends into an ocean or other large body of water





7. Color the cod, the fish swimming near Cape Cod, brown.


8. Color the Martha's Vineyard cottage with bright colors.



Mayflower



American elm




Black-capped chickadee

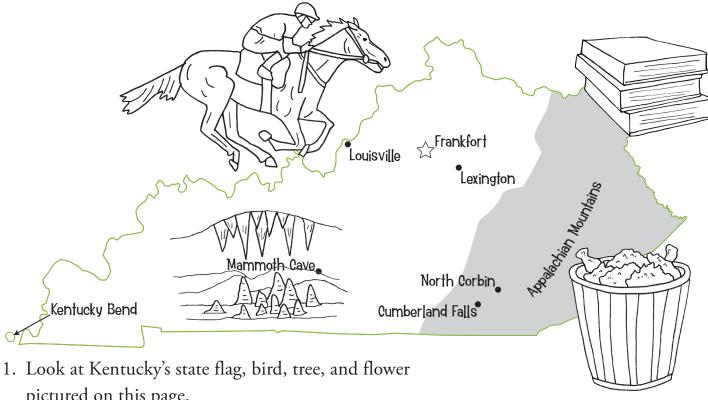
#### South: Kentucky



Write the word **moonbow** on the blank. Trace over the faint lines and add your own details to illustrate a moonbow over Cumberland Falls in Kentucky.

a rainbow that appears when the light of the moon shines just right on water droplets in the air





- pictured on this page.
- 2. Color Kentucky red on the map at the beginning of this book.
- 3. Color the star that marks Frankfort, the capital of Kentucky, yellow.
- 4. Color the horse and rider racing in the Kentucky Derby in Louisville the colors of your choice.
- 5. Color the Kentucky Bend green.
- 6. Color the Mammoth Cave formations brown.
- 7. Color every other stripe on the bucket red. Color the Kentucky Fried Chicken inside the bucket brown.
- 8. Draw mountains in the shaded area marked "Appalachian Mountains."
- 9. Color the books a pack horse librarian carried through the Appalachian Mountains.









Northern cardinal



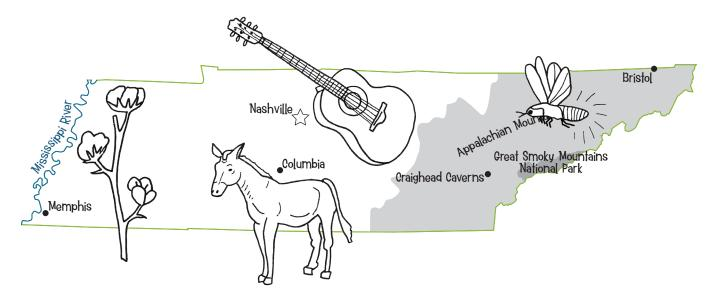
#### South: Tennessee



Write the words **underground lake** on the blank. Trace over the faint lines and add your own details to illustrate the Lost Sea in Tennessee.

a lake below the surface of the ground





- 1. Look at Tennessee's state flag, bird, tree, and cultivated flower pictured on this page.
- 2. Color Tennessee red on the map at the beginning of this book.
- 3. Color the star that marks Nashville, the capital of Tennessee, yellow.
- 4. Make the firefly light up by coloring its back section yellow. Color its head red. Color the rest of its body and its top wings black. Color its other set of wings gray.
- 5. Color the guitar beside Nashville, the Music City, the color of your choice.
- 6. Color the mule beside Columbia, the Mule Capitol of the World, brown or gray.

7. Draw another cotton plant beside Memphis, the city that was once the Cotton Capital

of the World.









Our 50 States Atlas Workbook © 2020 Notgrass Company